

# Elephant Vocalization Direction of Arrival Estimation and External Factors Affecting Wave Propagation Using Acoustic Sensor Network

M.Mayilvaganan<sup>1</sup>, M.Devaki<sup>2</sup>

Associate Professor, Department of Computer Science, P.S.G college of Arts and Science, Coimbatore, India Research Scholar, Department of Computer Science, P.S.G College of Arts and Science, Coimbatore, India

**ABSTRACT:** In our real time experimental analysis the acoustic sensor estimates the specific target (elephant) coverage localization at 3 different types of forests. The proposed method consists of estimating Direction of Arrival Estimation using partial hyperbolic circular array and also identified few external factors affecting outdoor propagation and acoustic source localization in forest. We already identified and proposed the two atmospheric conditions affecting sound propagation (wind speed and wind Direction) variation in source and sensor (near by and far away). Now, we started our work to identify some of the additional external factors affecting source localization in densed forest. Our proposed results revealed the various atmospheric conditions (temperature, humidity and Wind velocity, reverberation (echo) inside the densed forest) affects the accuracy of source localization.

Keywords: acoustic sensor; hyperbolic circular array; acoustic soure, localizations.

#### I. INTRODUCTION

Sound Source Localization (SSL) using Sensor Network application at forest is one of the emerging research topics since the early 1990's. Acoustic Circular Array is fixed for while covering the specific target in outdoor environment. In our real time implementation the outdoor environment (forests) can be extremely affected by external factors[1]-[3]. Elephant sounds are recorded in sensor board at the same time other sounds emitted by other source are also recorded. We have fixed 8 sensor for our application to estimate direction at forest and 4 Sensors circularly covered around (maximum) 3 kms for estimating the Direction of Arrival and remaining sensors used for recording the Temperature, Wind Speed, Wind direction and Humidity. Sensor positions are arranged as (Top,Bottom,Left,Right or East/West/North/South). Database Management System was processed for Sound recorded at different locations. The file name stored in sensor's are related to their original direction(East,west,north and south)[4][6]. Due to limited battery power efficiency sensor's are enable mode if they sense the signal otherwise all the nodes are sleep mode. As soon as sensor detects the signal, acoustic fingerprint(Database) is designed and signal pre processing (A/D conversion, Filtering and Compression) are done. Using the pre processed signal SPIN routing protocol is designed. The purpose of using SPIN protocol is to eliminate redundancy.

In our real time experimental analysis we have faced the following problem and rectified [7]. If two sensor's store a similar signal in exactly the same time. SPIN routing protocol is designed to eliminate the signal redundancy occurred in sensor. In order to use the battery energy efficient the sensor network operation used here is synchronous protocol[8]-[10]. After estimating the DOA arrival we are identified and work some of the few external factors affecting outdoor propagation in forest. The external factors are (i) temperature changing the speed of sound profile (iii) wind speed and direction changing the speed of sound profile iii)reverberation inside the forest(echo,scattering,relection) iv)diffraction by barriers and other considerations.

The rest of the paper is structured as follows. Chapter 2 discusses the existing approaches for finding the Direction of Arrival. Chapter 3 explains the proposed methodology for DOA estimation. Chapter 4 reveals the experimental results for DOA estimation and Error Analysis for external factor affecting outdoor propagation in forest. Chapter 5 outlines the Results and Discussion. Finally, Chapter 6 concludes the paper.

### II. REVIEW OF EXISTING APPROACHES

Specific target DOA estimation in forest is one of the essential sensor network applications in forest. Estimating DOA for an acoustic source of narrow band sources where origin of the source is far away from the sensor array Copyright to IJIRCCE www.ijircce.com 789



optimal algorithm are processed in existing techniques such as multiple signal classification (MUSIC) the minimum variance method of Capon, estimation of signal parameters via rotational invariance technique (ESPRIT) and more. Better performance was achieved at higher the SNR[10]-14]. The standard method for estimating DOA is ML method.

Observed parameters are essential for formulating likelihood function. Estimation of ML with respect to all unknown parameters, which may include the source DOA angles, the signal covariance, and the noise parameters by maximizing the likelihood function. There are different optimization techniques available in literature for optimization of ML function like AP-AML, simulated annealing (SA), genetic algorithms (GA) fast EM and SAGE algorithms and a local search technique e.g. Quasi-Newton methods[13]. The evolutionary algorithms like genetic algorithm , particle swarm optimization and simulated annealing [can be designed to optimize the ML function. Genetic algorithm and particle swarm optimization had already used as a global optimization technique to estimate the DOA for uniform array[15].

#### III. PROPOSED METHODOLOGY AND DATA FOR RESEARCH

Problem Identification

Let us consider an circular omni-directional array of n sensor which sense the random signal generated at least one target coverage etc, from the specific target around 3 km's with the unknown location or Direction of Arrival (DOA), w be the direction of sensor located in the forest, L be the life time of a sensor, dc be the set of directions that cover a target[6][18].

Signal Generation in Hyperbolic Circular array

The prototype for all Hyperbolic Partial Differential equations of one-way wave equations.

$$u_t + au_x = 0$$

where a is a constant, t represents time, and x represents the spatial variable.

Before estimating the Direction of Arrival, the recorded signals are pre processed. After pre processing the digital signal is stored in the Acoustic Fingerprint. Routing Protocols are designed for data transmission between acoustic sensor network. Due to limited battery power efficiency the sensor network are divided in to three modules[13].

(1)

(i) Sensor identification and Management

(ii) Routing Protocol

(iii) Network Topology

The following figure represents the signal pre processing results before direction of arrival estimation.

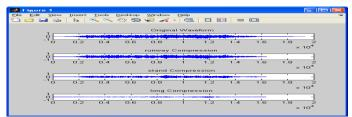


Fig 1.Original and compressed signals



Fig 2.Original signal and filtered signals

# IV. EXPERIMENTAL RESULTS AND DISCUSSIONS

Due to several external factors our DOA accuracy is affected in densed forest. Due to heavy wind speed, the elephant emits the sound far away from the sensor the results are affected by various metrological condition such as(wind speed



and temperature) etc. The following figure shows the doa estimation for an stand alone elephant in the palamalai hill. Due to heavy wind speed DOA results are highly affected by error rate.

Figure 1 Sile Edit View Ins	ert Iools Desktop Window Help			
100.				
T		Υ		
90	kkkkkkk			
80				
80				
70				
60				
60				
60				
40 0	sensor locations			
40 T ±	source true location			
30 -L 🗢	source estimated location			
20				
10	kkkkkkk			
_				
<u>د چ</u>	0 20 30 40 50 60 70 80			

(Fig 3: DOA estimation for stand alone elephant, when the wind speed is about 5miles/hour at Palamalai)

# Factors Affecting Outdoor Sound Propagation In Forest

In our real time implemention using acoustic sensor at forest we are facing the following external factors affecting the sound propagation at forest[16]-18]. They are listed as follows,

- 1. Attenuation from geometrical divergence
  - Distance between source and sensor (near & far away)
- 2. Wind changing the speed of sound profile
- 3. Temperature changing the speed of sound profile
- 4. Reverberation inside the forest(Echo)
- 5. Types of source-Point, Enlarge and Medium objects
- 6. Humidity affecting the speed of sound profile
- 7. Diffraction by Barriers (trees and vegetation) and other considerations(reflection, scattering0 etc.,

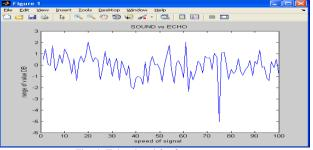


Fig. 4. Echo signal for forest area

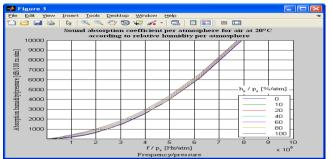


Fig 5.Humidity and temperature based sound changing signal:




Fig 6.Reverberation inside the forest -Near end signal echo and echo canceller signal:



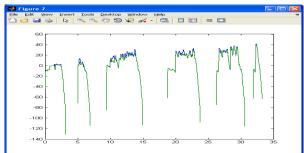


Fig 7 Diffraction by Barriers (trees and vegetation) and other considerations(reflection, scattering, etc.,

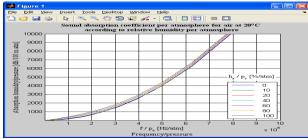


Fig 8.Humidity affecting the speed of sound profile

A Figure 1				
	rt <u>T</u> ools <u>D</u> esktop <u>Window</u> <u>H</u> elp	~		
🗅 😂 🖬 🌭   🗞   🔍 🔍 🧐 🐙 🖌 - 🔜   🗆 🖽   = 🗖				
80	temprature and speed	of sound		
70 -		+ +temperature level		
60 -		+ -		
50 -		-		
40 -		+ -		
30 -	+	-		
20 -	+	-		
10-10- 340-346	5 360 365 360 365 3	70 375 380 385 390		

Fig 9.Temperature changing the speed of sound profile

## DATA FOR RESEARCH

The following figure show the acoustic data collected from mudumalai hills. The parameters for elephant sound recordings are listed as follows.

#### TARGET CATEGORY : 1)ESCALATION -WALKING

TOTAL NO. OF TARGETS : 3 WIND SPEED : 5 miles/hr WIND DIR : EAST TEMP : MAX-72 F, MIN-22 C RELATIVE HUMIDITY : 74% HEIGHT ABOVE GROUND : 12fT RECORDING SOUND TIME AND DATE : 10 AM , 10/12/2012 RECORDING LOCATION : MUDUMALAI FOREST LATITUDE :11.57 LONGITUDE : 76.59 SAMPLING FREQUENCY : 500 micro sec ELEPHANT TYPE : BABY/ADOLESCENT/ ADULT HOOD FILE NAME : \*3.WAV VISIBILITY : 10KM CLOUD COVERAGE : 5%





Fig. 10. Elephant walking at Mudumalai

#### V. RESULTS AND DISCUSSIONS

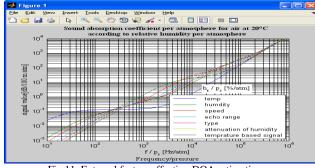


Fig 11. External factors affecting DOA estimation

Our proposed results show that due to some external factors the direction of arrival estimation or source localization error are affected. Due to several external factors at forest the source localization is affected by the following reasons. (i) humidity and temperature (ii) enlarged object bear by sensor (iii) reverberation inside the forest(echo). Due to diffraction by barriers, trees and vegetation when the object emit the source localization achieves high accuracy. Otherwise source and sensor far away from sensor field, temperature variation and reverberation in forest (echo) affects the localization error.

#### VI. CONCLUSION AND FUTURE SCOPE

This paper, we proposed a methodology for estimating direction of arrival and error analysis for outdoor atmospheric conditions using hyperbolic partial circular array. Our DOA estimation results are very encouraging about using limited battery power and minimum number of sensor nodes. In future our work enhances in two directions (i) identifying more external factors (type of ground surface, thunder, lightning, under water) affecting direction of arrival. (ii) Simultaneously monitor and estimating the direction of arrival for more than one source.

#### REFERENCES

- [1] J. Haitsma and T. Kalker, "A Highly Robust Audio Fingerprinting System," in Proceedings of the International Symposium on Music Information Retrieval, Paris, France, 2002. (2004).pp 1-2
- [2] Cano, P., E. Batlle, T. Kalker, and J. Haitsma. A review of audio fingerprinting. The Journal of VLSI Signal Processing pp.2-3
- [3] Haitsma, J., T. Kalker, and J. Oostveen. Robust audio hashing for content identification. Proc. Of the Content-Based Multimedia Indexing pp 3-4.
- [4] S.Poornachandra, B.Sasikala Digital Signal ProcessingDigital Signal Processing, Vijay Nicole imprints Private Limited. ISBN: 81-8209-.pp 4-5.
- [5] M. Brandstein and D. Ward, Eds., Microphone Arrays: Signal Processing Techniques and Applications, Springer, 2001. Pp 4-6
- [6] B.Somanathan Nair., Digital Signal Processing Theory, Analysis and digital Filter Design(textbook) prentice hall of india private limited.
- [7] D.B.Ward and R.C.Williamson, "Particle filter beamforming for acoustic source localization in a reverberant environment,"
- in Proc. IEEE ICASSP, Orlando, FL, USA, May 2002.
- [8] J. Haitsma, T. Kalker, and J. Oostveen. An efficient database search strategy for audio fingerprinting. In IEEE workshop on Multimedia Signal Processing, St. Thomas, USVI, 2002.
- [9] M. Stevenson, V. Stanford, 3 and C. Rochet3 An Automated Acoustic SystemtoMonitor and Classify Birds Hindawi Publishing Corporation EURASIP Journal on Applied Signal Processing Volume 2006, Article ID 96706, Pages 1–19
- [10] T. Gustafsson, B. Rao, and M. Trived "Source localization in rever-berant environments: performance bounds and m estimation," in Proc. of ICASSP, 2001



- [11] Y. S. Huang, Y. P. Huang, K. N. Huang, and M. S. Young "An accurate air temperature measurement system based on an envelope pulsed ultrasonic time-of-flight technique", Rev. Sci. Instrum. 78, 115102, 2007.
- S. M. Kay, Fundamentals of Statistical Signal Processing:Estimation Theory. Englewood Cliffs, NJ: Prentice-Hall, vol. I, 1993.
- [12] N. Patwari, A. O. Hero , M. Perkins, N. S. Correal, "Relative Location Estimation in Wireless Sensor Networks", IEEE transactions on signal processing, vol. 51, No. 8, Aug 2003.
- [13] K. Delin, S. Jackson, D. Johnson, S. Burleigh, R.Woodrow, J. McAuley, J. Dohm, F. Ip, T. Ferre, D. Rucker, and V. Baker, "Environmental studies with the sensor web: Principles and practice," Sensors 5, pp. 103-117, 2005.
- [14] D. Culler, D. Estrin, and M. Srivastava, "Overview of sensor networks," IEEE Computer 37, pp. 41-49, Aug. 2004.
- [15] Chinthaka M. Dissanayake Propagation Constraints in Elephant Localization Using an Acoustic Sensor Network 978-1-4673-1975
- 16] J. V. Wijayakulasooriya, "Automatic Recognition of Elephant Infrasound Calls Using Formant Analysis and Hidden Markov Model", 6th
- International Conference on Industrial and Information Systems, Sri Lanka, Aug. 2011. [17] W. R. Langbauer, K. B. Payne, R. A. Charif, L. Rapaport, F. Osborn, "African elephants respond to distant playbacks of low-frequency conspecific calls", J. Exp. Biol. 157: 35-46, 1991.